Identifying the Sources of Fugitive Methane Associated with Shale Gas Development, updated with new data, Jan 2012

Karlis Muehlenbachs Department of Earth and Atmospheric Sciences University of Alberta Edmonton, Canada karlis.muehlenbachs@ualberta.ca

Original presented on Nov. 14, 2011 at "Managing the risks of shale gas: Identifying a pathway toward responsible development" held at Resources For the Future, Washington, DC.

http://www.rff.org/Events/Pages/Managing-the-Risks-of-Shale-Gas.aspx



http://shakespearessister.blogspot.com/2011/09/holy-shit.html

http://inafutureage.wordpress.com/2010/06/22/your-land-my-land-gasland/



Source of gas in burning water:

Industry induced

Or natural background?

http://www.treehugger.com/natural-sciences/alberta-oil-gas-collateral-damage-she-can-light-her-water-on-fire.html

Natural gas seeps



NW Alberta, Canada

M. Schoell 1 and G. Etiope 2

Eternal flame, Chimaera Turkey



Anthropogenic gas seeps

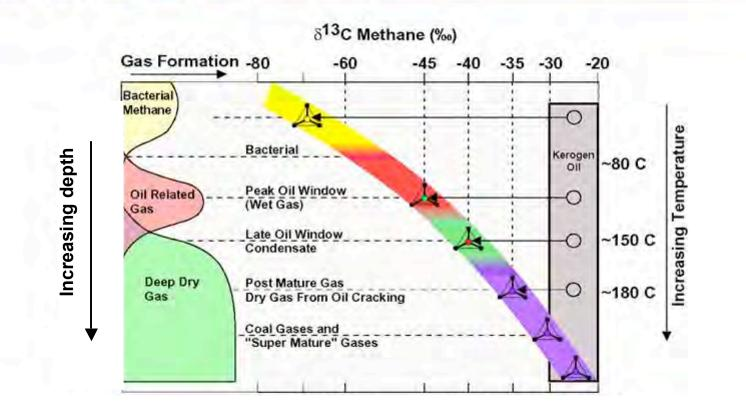


Well Head, Dimock, PA

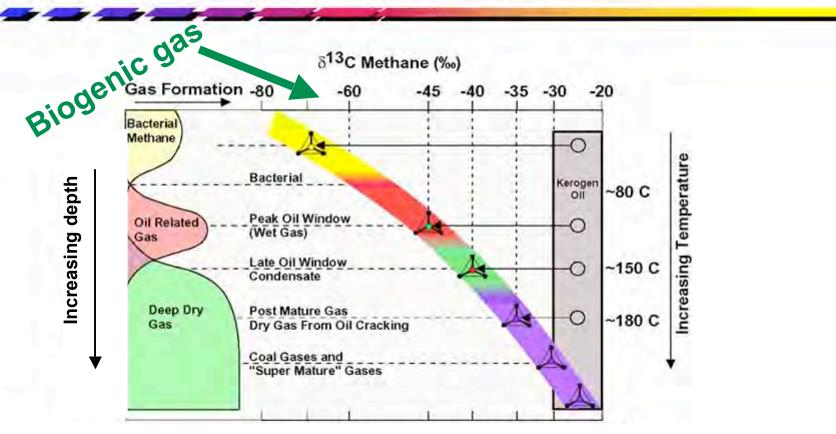


Gas well, leaking 1914-2010, Turner Valley, Alberta

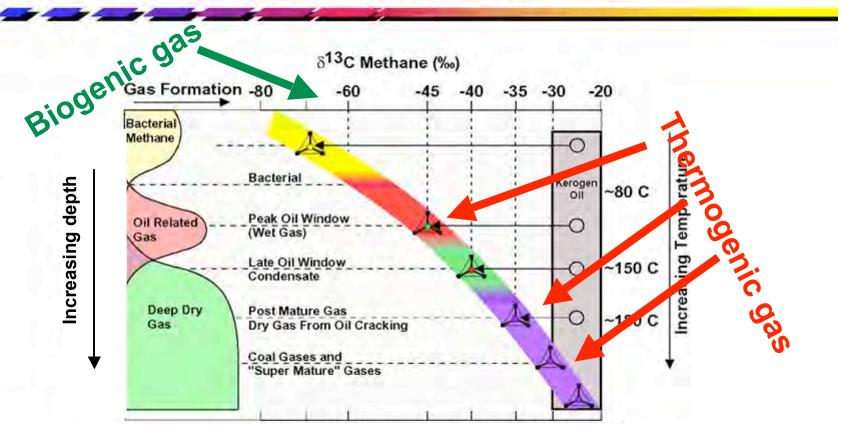
New Technology Magazine | April 2010



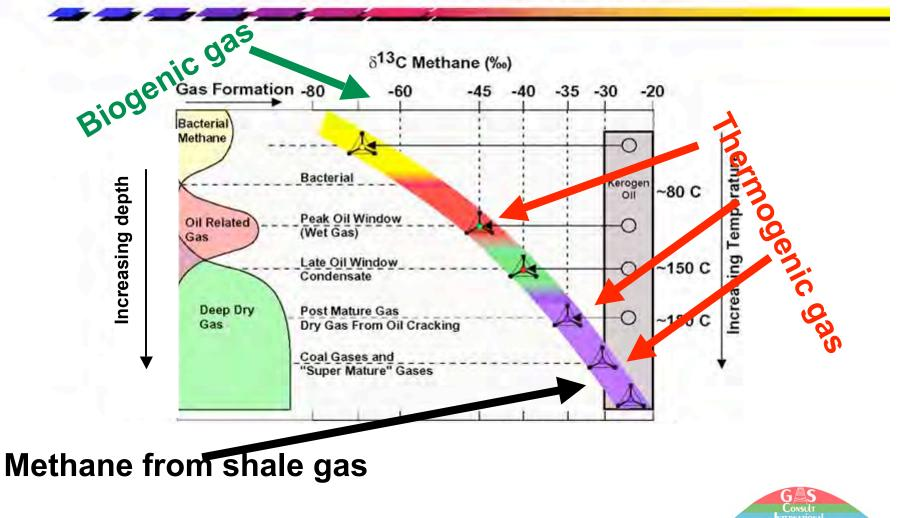




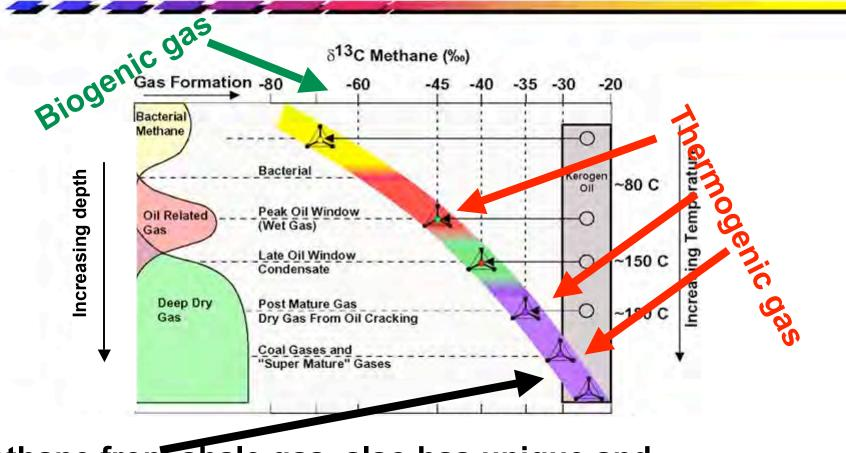












Methane from shale gas, also has unique and diagnostic ethane and propane values




"If a well bore is properly cased with steel and cemented, the risk of any interaction between drinking water and fracturing fluid is 'significantly diminished,' said Mike Dawson, president of the Canadian Society for Unconventional Resources."

"http://www.calgaryherald.com/technology/Living+fear+fracking/5627318/story.html#ixzz 1cIDFq5Rv "If a well bore is properly cased with steel and cemented, the risk of any interaction between drinking water and fracturing fluid is 'significantly diminished,' said Mike Dawson, president of the Canadian Society for Unconventional Resources."

"http://www.calgaryherald.com/technology/Living+fear+fracking/5627318/story.html#ixzz 1cIDFq5Rv

Yes, but, what happens if the job is <u>not</u> done right?

How <u>frequently</u> are instances of poor cementing and casing problems encountered?




From Schlumberger, Oilfield review

Poor cementing and tubing failures lead to gas migrating to surface, causing:

Sustained casing pressure

Surface casing gas



From Schlumberger, Oilfield review

Poor cementing and tubing failures lead to gas migrating to surface, causing:

Sustained casing pressure

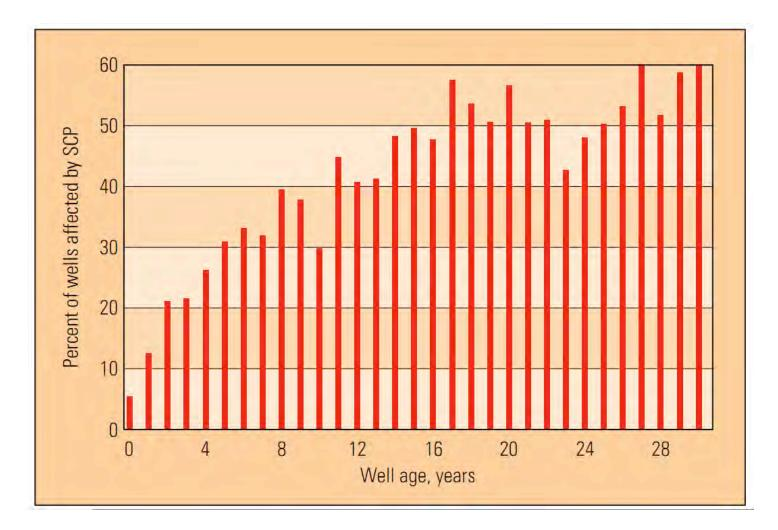
Surface casing gas

Note: gas can leak from production tubing or from anywhere up the well bore leading to

Soil contamination

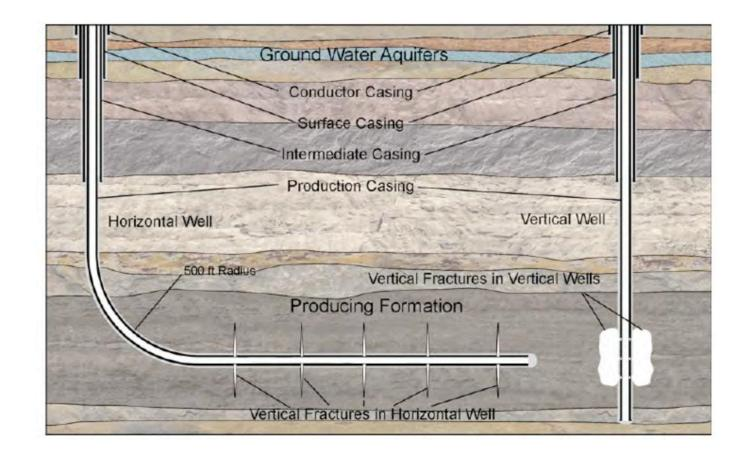
Aquifer contamination

Problems and poor cementing are common and lead to gas migration and sustained casing pressure



From Schlumberger, Oilfield review

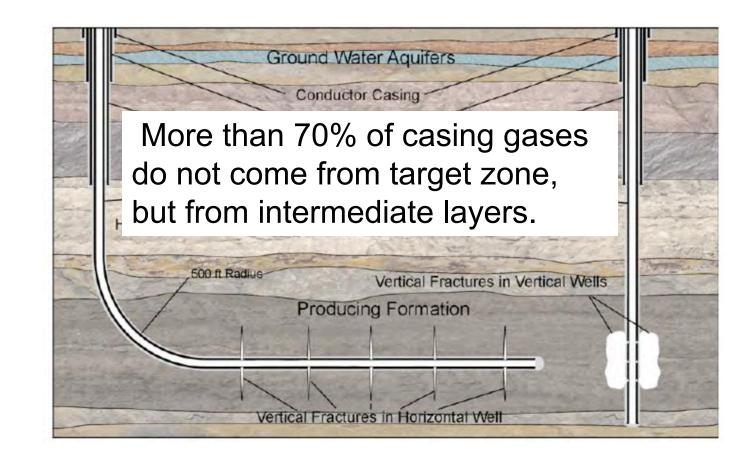
A series of casings are placed to intercept fugitive gas migrating along well bores



Schematic stratigraphy

EPA HF Workshop March 10-11, 2011 Arlington, VA TSA, Inc.

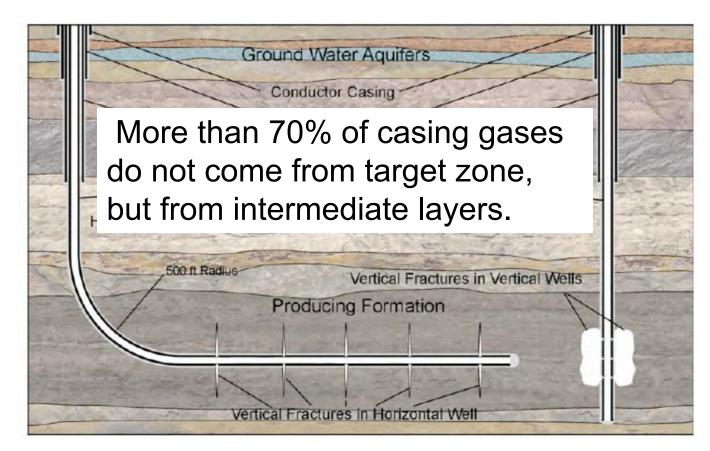
A series of casings are placed to intercept fugitive gas migrating along well bores



Schematic stratigraphy

EPA HF Workshop March 10-11, 2011 Arlington, VA TSA, Inc.

A series of casings are placed to intercept fugitive gas migrating along well bores



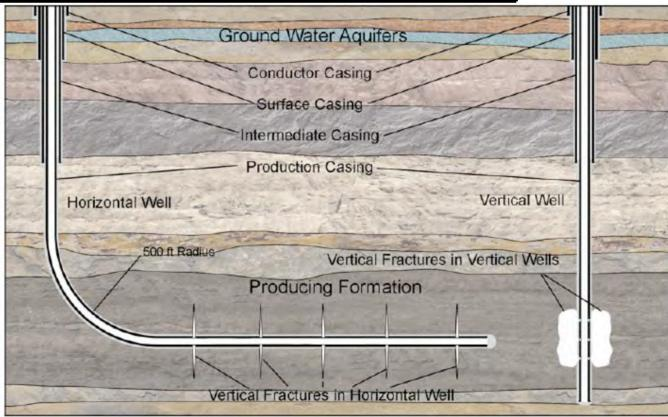
Schematic stratigraphy

But are casings effective in preventing gas migration to surface?

	production gas	surface casing gas	gas bubbles well cellar *	
methane	-37.17	-38.37	-36.61	
ethane	-41.12	-37.54	-41.49	
propane	-39.54	-32.08	-36.23	

Carbon isotope values

*Analysis are of gas from standing water in the well cellar. No data related to ground water at this well.



Schematic stratigraphy Not related to Quebec Stratigraphy

	production gas	surface casing gas	gas bubbles well cellar *	
methane	-37.17	-38.37	-36.61	
ethane	-41.12	-37.54	-41.49	
propane	-39.54	-32.08	-36.23	

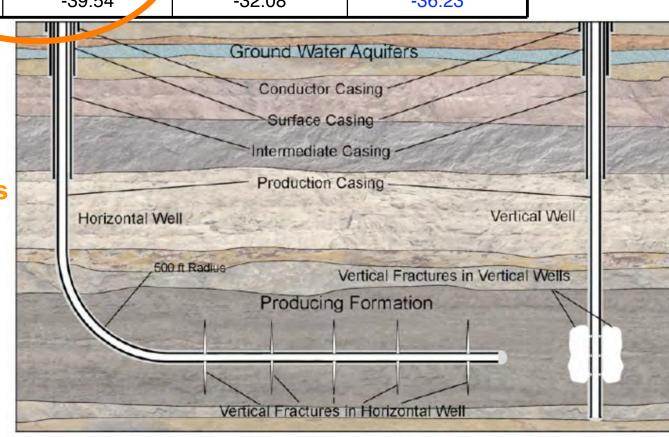
Carbon isotope values

*Analysis are of gas from standing water in the well cellar. No data related to ground water at this well.

"roll over" or reversal, diagnostic of shale gas

Schematic stratigraphy Not related to Quebec

Stratigraphy



Carbon isotone values

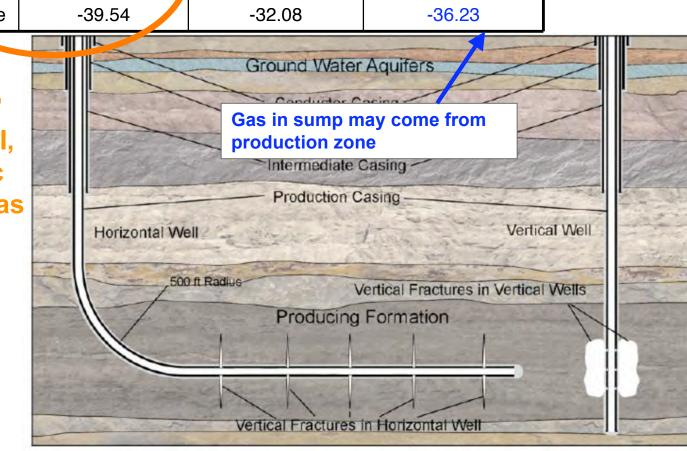
	production gas	surface casing gas	gas bubbles well cellar*			
methane	-37.17	-38.37	-36.61			
ethane	-41.12	-37.54	-41.49			
propane	-39.54	-32.08	-36.23			


*Analysis are of gas from standing water in the well cellar. No data related to ground water at this well.

"roll over" or reversal, diagnostic of shale gas

Schematic stratigraphy Not related to Quebec

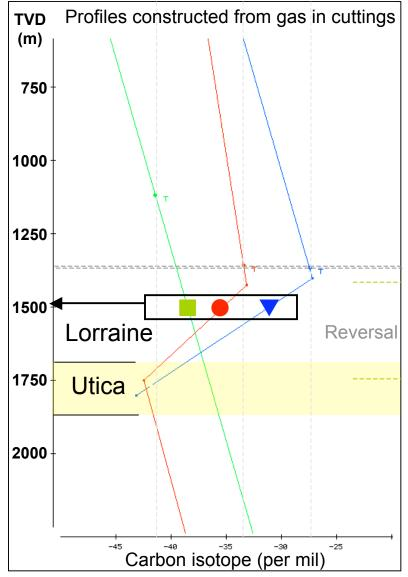
Stratigraphy





*Analysis are of gas from standing water in the well cellar. No data related to ground water at this well.

Carbon isotope variation of gases with depth from Quebec



Profile courtesy of Talisman Energy (Chatellier et al., 2012 in prep)

The source depth of the surface casing gas from St Edouard Hz1a may be about 1500 m as revealed by comparing its isotope fingerprint with the profile:

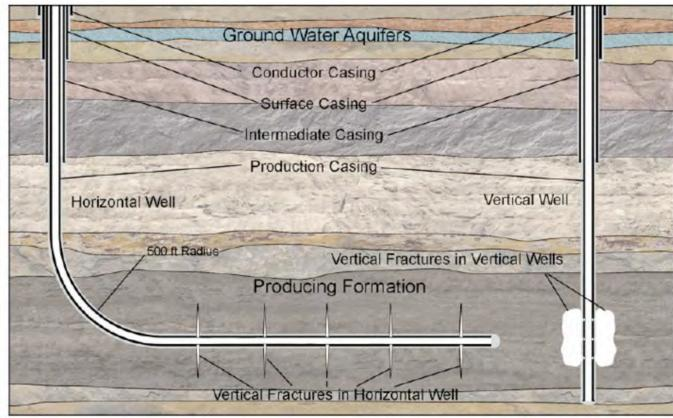
Isotope fingerprint C1 -38.37 C2 -37.54 C3 -32.08

Example from Gentilley 2, Quebec

Carbon isotope values

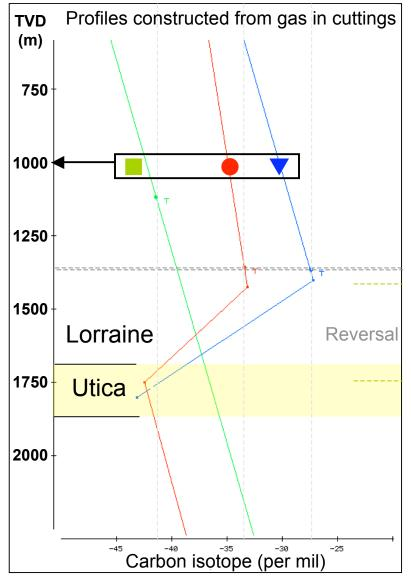
	production gas	surface casing gas	gas bubbles in well cellar*
methane	-35.79	-43.97	-41.42
ethane	-36.05	-34.55	-33.42
propane	-28.26	-29.07	-27.39

*Analysis are of gas from standing water in the well cellar. No data related to ground water at this well.



Schematic stratigraphy Not related to Quebec Stratigraphy

Carbon isotope variation of gases with depth from Quebec

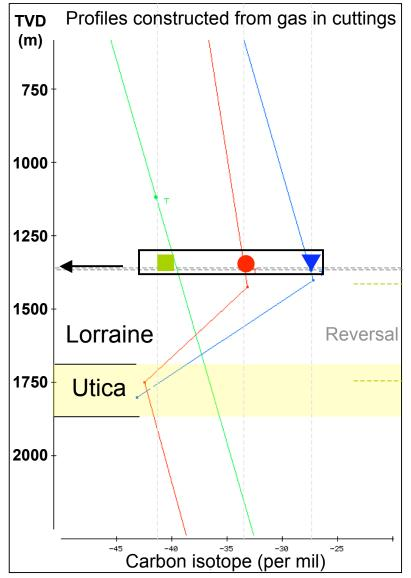


The source depth of the surface casing gas from Gentilley 2 may be about 1000 m as revealed by comparing its isotope fingerprint with the profile:

> Isotope fingerprint C1 -43.97 C2 -34.55 C3 -29.07

Profile courtesy of Talisman Energy (Chatellier et al., 2012 in prep)

Carbon isotope variation of gases with depth from Quebec



Profile courtesy of Talisman Energy (Chatellier et al., 2012 in prep)

The source depth of gas in the water in the well cellar from Gentilley 2 may be about 1300 m as revealed by comparing its isotope fingerprint with the profile:

> Isotope fingerprint C1 -41.42 C2 -33.42 C3 -27.39

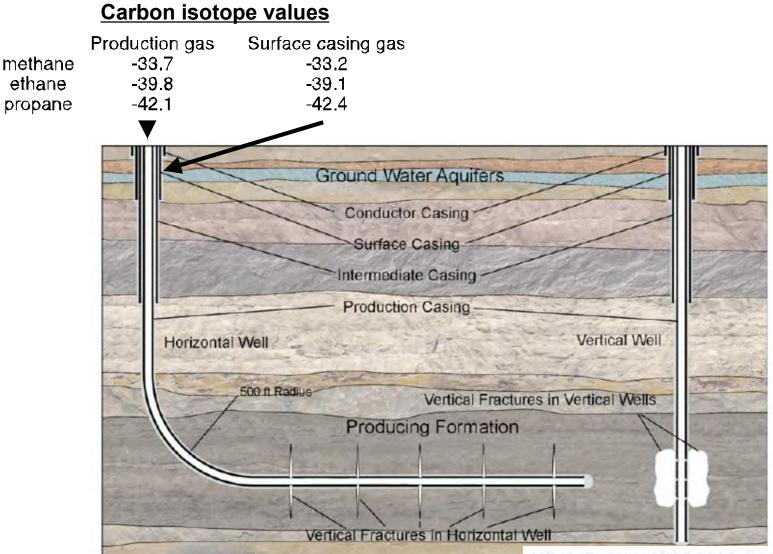
Quebec data summary

 Gas analysis are from surface casing vents and from standing water in cellars near the well head

Not from the Aquifer

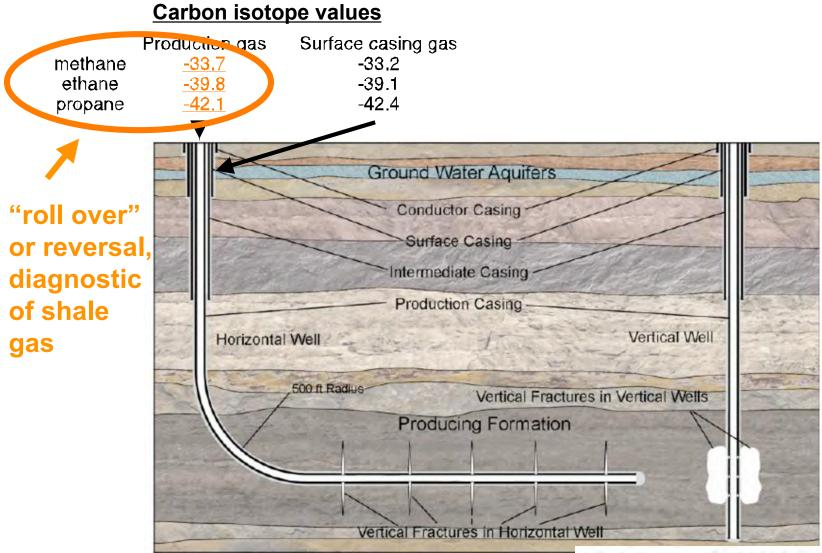
- No data related to groundwater is available
- Isotopic profiling is very useful to determine the source of gas.

An example from a shale gas well from Pennsylvania



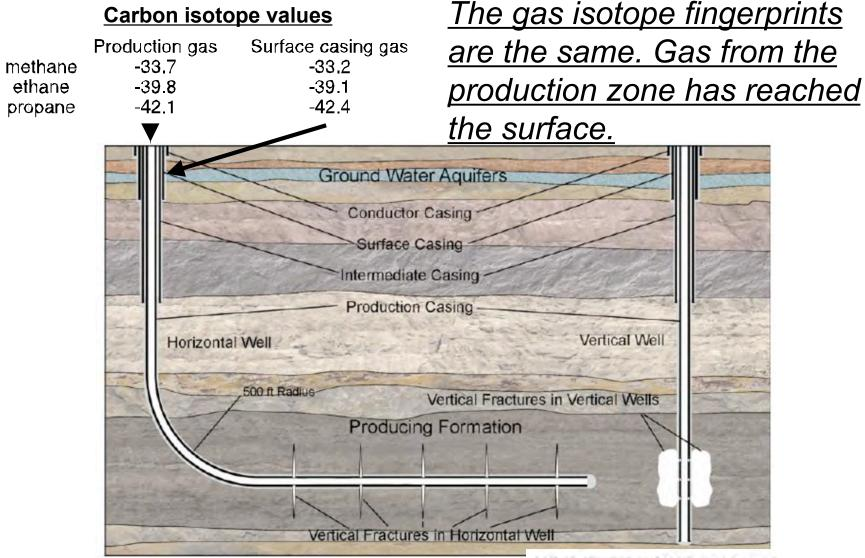
EPA HF Workshop March 10-11, 2011 Arlington, VA TSA, Inc.

An example from a shale gas well from Pennsylvania



EPA HF Workshop March 10-11, 2011 Arlington, VA TSA, Inc.

An example from a shale gas well from Pennsylvania



EPA HF Workshop March 10-11, 2011 Arlington, VA TSA, Inc.

Methane contamination of drinking water accompanying gas-well drilling and hydraulic fracturing

Stephen G. Osborn^a, Avner Vengosh^b, Nathaniel R. Warner^b, and Robert B. Jackson^{a,b,c,1}

*Center on Global Change, Nicholas School of the Environment, ^bDivision of Earth and Ocean Sciences, Nicholas School of the Environment, and 'Biology Department, Duke University, Durham, NC 27708

Edited* by William H. Schlesinger, Cary Institute of Ecosystem Studies, Millbrook, NY, and approved April 14, 2011 (received for review January 13, 2011)

Directional drilling and hydraulic-fracturing technologies are dramatically increasing natural-gas extraction. In aquifers overlying the Marcellus and Utica shale formations of northeastern Pennsylvania and upstate New York, we document systematic evidence for methane contamination of drinking water associated with shale-



Methane contamination of drinking water accompanying gas-well drilling and hydraulic fracturing

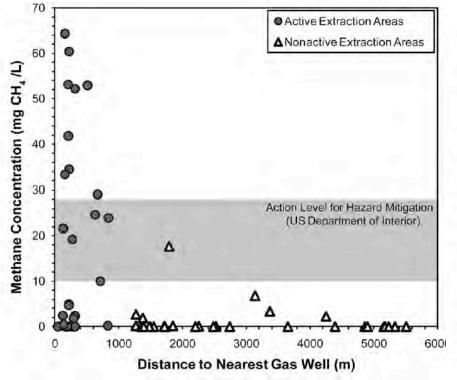
Stephen G. Osborn^a, Avner Vengosh^b, Nathaniel R. Warner^b, and Robert B. Jackson^{a,b,c,1}

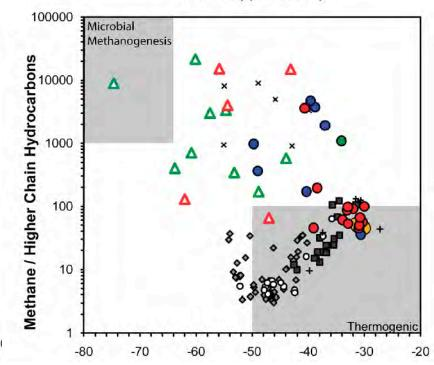
*Center on Global Change, Nicholas School of the Environment, ^bDivision of Earth and Ocean Sciences, Nicholas School of the Environment, and 'Biology Department, Duke University, Durham, NC 27708

Edited* by William H. Schlesinger, Cary Institute of Ecosystem Studies, Millbrook, NY, and approved April 14, 2011 (received for review January 13, 2011)

Directional drilling and hydraulic-fracturing technologies are dramatically increasing natural-gas extraction. In aquifers overlying the Marcellus and Utica shale formations of northeastern Pennsylvania and upstate New York, we document systematic evidence for methane contamination of drinking water associated with shale-







What is the source of methane in water wells?

Authors:

- 1) Gas released by hydraulic fracturing
- 2) Gas from faulty well bores/cement failure.

Critics:

- 1) Gas <u>not</u> proven to be from hydraulic fracturing
- 2) Gas may be natural background methane
- 3) Gas leaked from old wells
- 4) Gas from faulty well bores/cement failure.

More isotope data needed but what would conclusively ID problem gas?

Need isotope fingerprints for:

- Pre-drilling baseline for water wells
- Ethane (and propane) of water wells
- Gas from legacy/abandoned wells
- Gas in natural springs and seeps
- Gases from well casings
- Of production gases
- Mud gas isotope profiles in area.

More isotope data needed but what would conclusively ID problem gas?

Need isotope fingerprints for:

- Pre-drilling baseline for water wells
- Ethane (and propane) of water wells
- Gas from legacy/abandoned wells
- Gas in natural springs and seeps
- Gases from well casings
- Of production gases
- Mud gas isotope profiles in area.

Conclusions and suggestions to Industry and regulators:

To identify specific sources of gas contamination in groundwater we need to mandate baseline isotopic fingerprinting of methane, ethane and propane for:

- -Pre-development water wells
- –Production gases
- -Detailed gas isotope stratigraphy (mudgas isotope log)
- -Gases from:
 - conductor, surface and intermediate casings
 - legacy wells if present
 - natural seeps, springs and soil.

Conclusions and suggestions to Industry and regulators:

To identify specific sources of gas contamination in groundwater we need to mandate baseline isotopic fingerprinting of methane, ethane and propane for:

- -Pre-development water wells
- –Production gases
- -Detailed gas isotope stratigraphy (mudgas isotope log)
- -Gases from:
 - conductor, surface and intermediate casings
 - legacy wells if present
 - natural seeps, springs and soil.

*The above requirements are not onerous.